## What is coming in PostGIS 3.1 and new in PostGIS 3.0




(https://www.paragoncorporation.com) Regina Obe



(https://postgis.net)

#### PostGIS In Action 3rd Edition available for Purchase

- Get a copy of 2nd edition with purchase of 3rd edition
- Covers PostGIS 3 and 3.1
- Special promo 40% off (Jun 22 Jun 30 2020) on all Manning E-Books and hardcopy books including PostGIS In Action 3d <u>https://www.manning.com/books/postgis-in-action-third-edition</u> (<u>https://www.manning.com/books/postgis-in-action-third-edition</u>)
- 12 of 17 chapters completed.
- <u>https://www.postgis.us (https://www.postgis.us)</u> find code and data here
- Live Book <u>https://livebook.manning.com/book/postgis-in-action-third-edition</u> (<u>https://livebook.manning.com/book/postgis-in-action-third-edition</u>)



#### Safe Harbor Statement

Some of the following mentions are forward looking statements and intended to outline the direction of PostGIS development. They are not a commitment to deliver any code or functionality and should not be relied upon in making life altering decisions. The development, release, and timing of any features or functionality described is subject to change without warning.



# What is coming in PostGIS 3.1?

Manual: <u>https://postgis.net/docs/manual-dev/ (https://postgis.net/docs/manual-dev/)</u>

Windows: <u>https://postgis.net/windows\_downloads/</u> (<u>https://postgis.net/windows\_downloads/</u>) (has fresh updates for PostgreSQL 11,12,13)

Debian and Ubuntu: <u>https://apt.postgresql.org (https://apt.postgresql.org)</u> (has 3.1.0alpha1)

## New Functions in PostGIS 3.1 so far

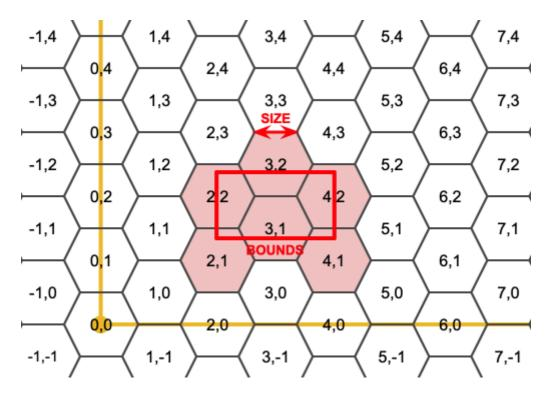
- Gridding functions ST\_HexagonGrid, ST\_SquareGrid, (in 3.1.0alpha1)
- ST\_MaximumInscribedCircle (in master)

## PostGIS 3.1 functions ST\_HexagonGrid

<u>https://postgis.net/docs/manual-dev/ST\_HexagonGrid.html</u> (<u>https://postgis.net/docs/manual-dev/ST\_HexagonGrid.html</u>)

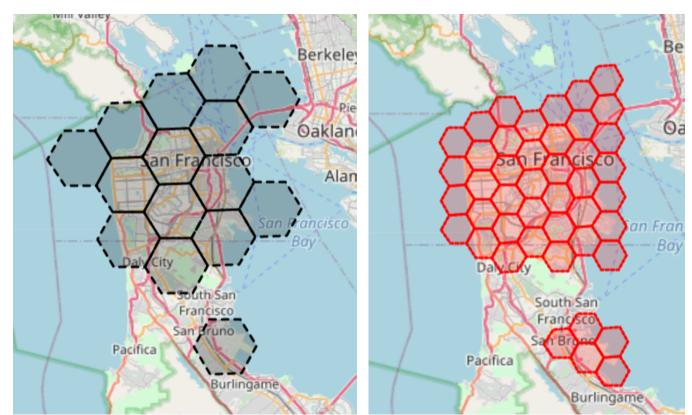
1. ST\_HexagonGrid creates a grid of the bounding box of geometry passed to it 2. Need ST\_Intersects to filter out the hexagons that don't intersect the geometry

3. The size is length of an edge on the hexagon



In this case we are using Northern CA State Plane feet.

```
SELECT grid.i, grid.j, ST_Union(grid.geom) AS geom
FROM ch11.cities AS c
    INNER JOIN ST_HexagonGrid(10000, c.geom) AS grid ON ST_Intersects(c.geom, grid.geom)
    WHERE c.city = 'SAN FRANCISCO'
GROUP BY grid.i, grid.j, grid.geom;
```



10,000 feet edge size

5,000 feet edge size

Hexagons cut at the middle, not able to nest a hexagon completely in another



## PostGIS 3.1 functions ST\_SquareGrid

<u>https://postgis.net/docs/manual-dev/ST\_SquareGrid.html</u> (https://postgis.net/docs/manual-dev/ST\_SquareGrid.html)

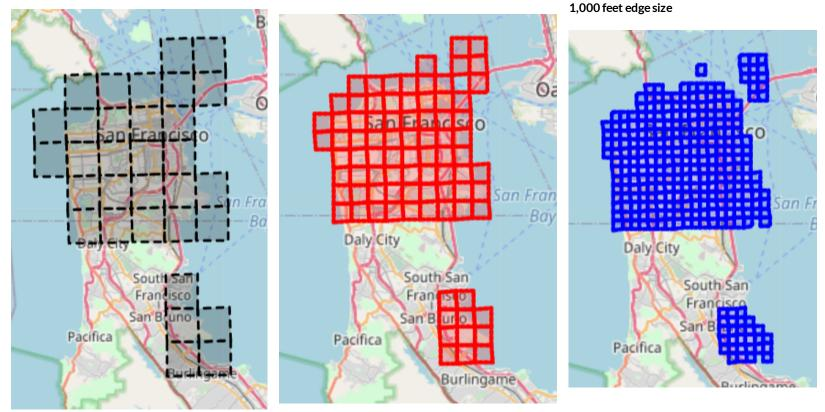
ST\_SquareGrid creates a grid of the bounding box of geometry passed to it
 Need ST\_Intersects to filter out the squares that don't intersect the geometry
 The size: 10,000 is length of an edge in measure of the units of the spatial reference system, in our case it would be California State Plane feet

#### PostGIS 3.1 ST\_SquareGrid San Francisco

SELECT grid.i, grid.j, ST\_Union(grid.geom) AS geom
FROM ch11.cities AS c
 INNER JOIN ST\_SquareGrid(10000, c.geom) AS grid ON ST\_Intersects(c.geom, grid.geom)
 WHERE c.city = 'SAN FRANCISCO'
GROUP BY grid.i, grid.j, grid.geom;

10,000 feet edge size

5,000 feet edge size



## Square Grids are neatly divisible fit into smaller grids

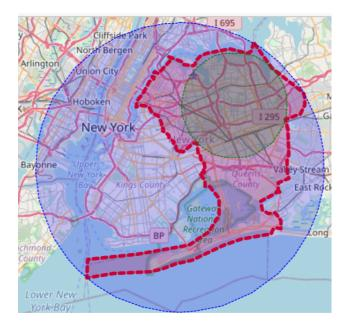


#### PostGIS 3.1: MaximumInscribedCircle - new vs. MinimumBoundingCircle

<u>http://postgis.net/docs/manual-dev/ST\_MaximumInscribedCircle.html</u> (<u>http://postgis.net/docs/manual-dev/ST\_MaximumInscribedCircle.html</u>) <u>http://postgis.net/docs/ST\_MinimumBoundingCircle.html</u> (<u>http://postgis.net/docs/ST\_MinimumBoundingCircle.html</u>)

```
SELECT ic.radius, ic.center, ic.nearest, ST_Buffer(ic.center, ic.radius) As geom
FROM ch11.boroughs AS c, ST_MaximumInscribedCircle(c.geom) AS ic
WHERE boroname = 'Brooklyn';
```

```
SELECT ST_MinimumBoundingCircle(c.geom) AS geom
FROM ch11.boroughs AS c
WHERE boroname = 'Brooklyn';
```



## Improvements in PostGIS 3.1 so far

- Ability to cast geometry to geojson directly
- Detoasting of geometries avoided with && -- means much faster relation operations
- Textual output functions like ST\_ASText, ST\_AsGeoJSON etc, 5-100x faster
- topology.GetRingEdges now implemented in C (postgis\_topology extension)
- ST\_Force3\* functions can now take a measure.

## Not Committed yet to PostGIS 3.1, but there is hope

- Improved robustness of ST\_Intersection and other functions if running GEOS 3.9.0. Should result in fewer Topology Exception errors when doing ST\_Intersection and ST\_Union
- Drop sfcgal (cgal binding) from postgis-3.so and spin-off as postgis\_sfcgal

## Key changes in PostGIS 3.0

- postgis\_raster now separate extension from postgis, for easier management
- minor by default dropped, so lib will be postgis-3, postgis\_raster-3, postgis\_topology-3 (for 3.0 and 3.1)
- Uses supportfn plumbing introduced in PostgreSQL 12 -- means better parallelism support, more cases where parallel will kick in without any changes.
- dropped functions ST\_Accum (use array\_agg)
- SFCGAL 2-d overloads ST\_Intersection, ST\_Intersects these functions now natively support 2D TINS and Polyhedral surfaces
- SFCGAL ST\_3DIntersects overload dropped ST\_3DIntersects native now supports TINS and solid Polyhedral Surfaces
- ST\_AsMVT functions now faster and support feature id
- Enhanced ST\_AsGeoJSON now can return a whole feature given a row
- On disk format changed now has 8 bytes for header (not noticable), your data gets converted to new format when you update data, but not doing a pg\_upgrade.

## How you upgrade from PostGIS 2.\* to PostGIS 3

ALTER EXTENSION postgis UPDATE; -- if running pre PostGIS 2.5

SELECT postgis\_extensions\_upgrade(); -- this unpackages raster

SELECT postgis\_extensions\_upgrade(); -- do again to repackage raster

#### How you install extensions in PostGIS 3+

CREATE EXTENSION postgis; CREATE EXTENSION postgis\_raster; -- used to be part of postgis extension CREATE EXTENSION postgis\_sfcgal; -- much of the functionality like dealing with 2d TINS a nd Polyhedralsurfaces now supported in PostGIS proper CREATE EXTENSION postgis\_topology; CREATE EXTENSION postgis\_tiger\_geocoder CASCADE; -- needs postgis and fuzzystrmatch

## Upgrading from PostGIS 3.0 to PostGIS 3.1

SELECT postgis\_extensions\_upgrade();

## Minor version dropped from Lib

```
Before:
    postgis-2.5.so
    rtpostgis-2.5.so
    postgis-topology-2.5.so
In 3.0:
    postgis-3.so
    postgis-raster-3.so
    postgis-topology-3.so
In 3.1 for 3.forevermore:
    postgis-3.so
    postgis-raster-3.so
```

postgis-topology-3.so

For developers who need to test both versions and cook their own PostGIS meal:

```
./configure --with-library-minor-version
```

PostGIS 3.0 uses index supportfn instead of In-lining

## PostGIS 3.0 supportfn

In past below did not parallelize well without turning a bunch of knobs, with PostGIS 3+12 it does with very little change in settings aside from number of processors and gathers.

```
SELECT p.pid, p.geom, s.name As street_name
FROM parcels AS p
INNER JOIN streets AS s ON ST_Intersects(p.geom, s.geom);
```

# PostGIS Pre-3.0/PostgreSQL < 12 Relied on SQL Inlining for index magic

In 2.5 or PostgreSQL < 12, geometry ST\_Intersects looked like:

```
CREATE OR REPLACE FUNCTION st_intersects(
   geom1 geometry,
   geom2 geometry)
   RETURNS boolean
   LANGUAGE 'sql'
   COST 100
   IMMUTABLE PARALLEL SAFE
AS $$$SELECT $1 && $2 AND _ST_Intersects($1,$2)$$;
```

# PostGIS 3+/PostgreSQL 12+ Uses magic support fn for index magic

geometry/geography ST\_Intersects now looks like:

```
CREATE OR REPLACE FUNCTION st_intersects(
   geom1 geometry,
   geom2 geometry)
   RETURNS boolean
   LANGUAGE 'c'
   COST 10000
   IMMUTABLE STRICT PARALLEL SAFE
   SUPPORT postgis.postgis_index_supportfn
AS '$libdir/postgis-3', 'ST Intersects';
```

### PostGIS 3.0 enhanced GeoJSON support to now accept full features

very very old way of creating a feature collection -<u>https://www.postgresonline.com/journal/archives/267-Creating-GeoJSON-Feature-</u> <u>Collections-with-JSON-and-PostGIS-functions.html</u> <u>(https://www.postgresonline.com/journal/archives/267-Creating-GeoJSON-Feature-</u> <u>Collections-with-JSON-and-PostGIS-functions.html</u></u> (painful)

New way

```
SELECT json_build_object('type', 'FeatureCollection', 'features',
    json_agg(ST_AsGeoJSON(c.*)::json) )
FROM ch11.cities AS c
-- (transform is just to convert to 2227 North CA stateplane feet)
WHERE c.geom && ST_Transform(ST_MakeEnvelope(-122, 37.74, -121.5, 38,4326 ), 2227);
```

#### In [ ]: %%sql

SELECT ST\_AsGeoJSON(a.\*)
FROM ch09.airports AS a
WHERE municipality ILIKE 'BOSTON%' LIMIT 3;

## PostGIS 3.0 ST\_ASMVT faster and more parallelizable

If you are new to Mapbox Vector Tiles, try using <u>https://github.com/CrunchyData/pg\_tileserv</u> (<u>https://github.com/CrunchyData/pg\_tileserv</u>) (Crunchy Data pg\_tileserv). pg\_tileserv is a minimalist tile server written in Go that leverages PostGIS MVT functions. General concept behind it detailed - <u>https://info.crunchydata.com/blog/dynamic-vector-tiles-from-postgis (https://info.crunchydata.com/blog/dynamic-vector-tiles-from-postgis)</u>

1. Download the binary for your OS

2. Create a shell script # Nix

export DATABASE\_URL=postgresql://postgres:password@localhost/postgis\_in\_action
pg\_tileserv

### Windows

set DATABASE\_URL=postgresql://postgres:password@localhost/postgis\_in\_action
pg\_tileserv

1. Edit the packaged pg\_tileserv.toml file if you want to change the port etc.

2. Browse to http://localhost:7800 (http://localhost:7800)

#### pg\_tileserv catalog

#### pg\_tileserv

#### Service Metadata

• index.json for layer list

#### **Table Layers**

- ch01.restaurants (preview | json)
- ch04.arc\_pois (preview | json)
- ch04.planet\_osm\_roads (preview | json)
- ch04.restaurants (preview | json)
- ch04.us\_boundaries (preview | json)
- ch04.us\_counties (preview | json)
- ch05.arc\_test (preview | json)
- ch05.timezones (preview | json)
- ch09.land (preview | json)
- ch09.road (preview | json)
- ch11.aussie\_track\_points (preview | json)
- ch11.aussie\_tracks (preview | json)
- ch11.boroughs (preview | json)
- ch11.cities (preview | json)
- ch11.stclines\_streets (preview | json)
- public.admin1 (preview | json)
- public.cities (preview | json)
- public.stclines\_streets (preview | json)

How do you use mapbox vector tiles for your maps?

#### In [ ]: from ipyleaflet import Map, VectorTileLayer, basemaps, LayersControl

```
# http://localhost:7800/ch04.us_counties/{z}/{x}/{y}.pbf #tile url for counties can use in
leaflet
vlparcels = VectorTileLayer(name='Parcels', url='http://localhost:7800/staging.parcels/{z}
/{x}/{y}.pbf')
vlff = VectorTileLayer(name='Fast Food', url='http://localhost:7800/ch01.restaurants/{z}/
{x}/{y}.pbf')
m = Map(center=(42.38,-71.12), zoom = 15, basemap=basemaps.OpenStreetMap.BlackAndWhite)
m.add_layer(vlparcels)
m.add_layer(vlff)
m.add_control(LayersControl())
m
```

